Nottingham City Council

Annual Infrastructure Funding Statement 2021-22



November 2022



Quick Guide to the Infrastructure Funding Statement 2021-22

The Community Infrastructure Levy (CIL) Regulations require all local planning authorities that enter into Section 106 planning obligations during a reporting year to publish an annual Infrastructure Funding Statement (IFS). The IFS should, as a minimum, include the information set out in <u>Schedule 2 to the Community</u> <u>Infrastructure Levy Regulations 2010</u> (as amended). This is the third IFS for Nottingham City and it covers the reporting period of **1 April 2021 to 31 March 2022**.

The IFS should give communities better insight into how Nottingham City Council has delivered new infrastructure using money provided by developers as part of the planning process.

Contents

1.0	Introduction	1
	Key headlines from the statement	1
	Planning Obligations	2
	Planning Reform – new nationally set Infrastructure Levy	3
2.0	Planning Obligations Report	4
	Local Plan Policies	4
	Supplementary Planning Documents/Guidance	10
	S106 Estimator Tool	11
	Use Class Order Changes	11
	Viability	12
	Infrastructure Funding Statement Requirements	12
3.0	Headline Figures	13
	Summary of Developer Contributions	13
	Monetary Contributions	13
	Monetary Contributions – Provided (Agreed) in 2021/22 per category	13
	Monetary Contributions – Received (paid) in 2021/22 per category	14
	Developer Contributions spent (expenditure) in 2021/22 per category	15
	Non-Monetary Contributions	18
	Example of Infrastructure Funding by Developer Contributions	18
	Other Infrastructure Funded by Planning Agreements in 2021/22	21
	Other Expenditure of Planning Obligation Receipts in 2021/22	21
	S106 Monitoring and Administration Costs	21
	Forecasting	22
	Planning Obligation receipts retained (Allocated and unallocated)	22
	Other Allocated receipts from Planning Obligations	26
Apper	ndix 1: The Regulatory Requirements for Infrastructure Funding Statements	28
••	ndix 2: List of Schedule 2 requirements for Section 106 Report of Infrastructure	
	ng Statements	
Gloss	ary	30

1.0 Introduction

- 1.1 This report provides information on the financial and non-financial contributions sought and received from developers for the provision of infrastructure to support development in Nottingham City. It also sets out the subsequent use of those contributions by the council. The report covers the financial year 1 April 2021 to 31 March 2022. This Infrastructure Funding Statement (IFS) should provide transparency for developers over the use of Developer Contributions and highlights the benefits of new development to communities.
- 1.2 Local Authorities are required to produce an annual IFS that sets out details of Developer Contributions, receipts and anticipated expenditure. This is to provide clarity and transparency to local communities and developers on the infrastructure and expenditure and in aligning this to planned development, as envisaged in the Local Plan.
- 1.3 Nottingham City Council does not have a Community Infrastructure Levy (CIL) in place and therefore seeks Developer Contributions through Planning Obligations.
- 1.4 Developers may also be required to enter into agreements under Section 278 of the Highways Act 1980 to secure permanent alterations or improvements to a public highway as part of a planning approval. Reporting on Section 278 Highways agreements is not a mandatory requirement and is not covered in this IFS.
- 1.5 Along with summary information, this IFS will also provide some examples of infrastructure projects that Nottingham City Council has delivered, planned, or allocated contributions towards during 2021-22. These demonstrate how Developer Contributions are an essential tool in unlocking and delivering growth across the city and ensuring that development provides the appropriate corresponding infrastructure. The Council is committed to ensuring all planning contributions are used in a fair and transparent way whilst meeting the requirements set out in the Section 106 of the Town and Country Planning Act 1990.

Key headlines from the statement

- 1.6 Within the reporting year:
 - £9.3m of funding was Agreed (used to fund capital expenditure) towards the provision of affordable housing, meeting the Council's increased demand for extra school places as well as enhancement of public open space and other infrastructure needs.
 - £2.2m has been received in S106 receipts mostly Commuted Sums towards highways, education, open space and affordable housing, but also towards employment & training.

- £0.8m has been spent on infrastructure.
- There is a **remaining balance** of **£10.6m** in the infrastructure fund (including Employment and Training).

Planning Obligations

- 1.7 Section 106 of the Town and Country Planning Act 1990 enables a local planning authority to secure benefits or control or restrict development. The requirements of a Planning Obligation are designed to mitigate the impact of a specific development and make the development acceptable in planning terms. A Planning Obligation might, for example, require the provision or contribution to a new or improved road, school, health facility or local green infrastructure. Local planning authorities can also seek Planning Obligations to secure a proportion of affordable housing from residential developments. For example, new residential developments place additional pressure on existing social, physical and economic infrastructure in the surrounding area. Planning Obligations aim to balance this extra pressure with improvements to the surrounding area to ensure that a development makes a positive contribution. In this example, the Council may seek Developer Contributions towards education improvements, affordable housing (on site or off-site), employment and training and the provision of additional or enhanced open space.
- 1.8 A Planning Obligation may require the provision of on-site Infrastructure , or, in appropriate cases, a financial payment to enable the Council to provide the Infrastructure off-site, or a combination of the two (such as the delivery of a new play area as part of a large development site and the provision of improvements to off site open space).
- 1.9 Planning Obligations commonly require;
 - **site-specific financial contributions** these are secured and must be used for defined purposes; for instance, the provision of education facilities, traffic and transport/highways related works, open space provision and affordable housing contributions (where accepted in lieu of on-site provision);
 - **provision of on-site** affordable housing, open space or education provision; and
 - **non-financial obligations**, including requirements such as training and employment management provision and travel plans.
- 1.10 Planning Obligations may only constitute a reason for granting Planning Permission if they meet the following:
 - necessary to make the development acceptable in planning terms;
 - directly related to the development; and
 - fairly and reasonably related in scale and kind to the development.

- 1.11 These tests are set out as statutory tests in <u>Regulation 122</u> (as amended by the 2011 and 2019 Regulations) and as policy tests in the <u>National Planning Policy</u> <u>Framework</u>.
- 1.12 Planning Obligations are registered as a local land charge and bind the land thus anyone who subsequently buys or takes an interest in the land will be bound by it.
- 1.13 Planning Obligations are secured on a site-by-site basis with payments typically being made in instalments as the development is built out and set Triggers are met. Developer Contributions can only be spent for the purposes for which they are collected and often within an Agreed timescale.
- 1.14 Spending is generally restricted to Infrastructure that is closely related or in close proximity to the originating development, (eg the same Ward area or adjoining wards. However, the Council covers a constrained geographical area which is generally easily accessible by public transport and contains "destination" open spaces, therefore Planning Obligations may in appropriate cases permit Developer Contributions to be committed or expended anywhere in the City. For example, in the case of Education, S106 funding could also be invested in developing or enhancing SEND provision anywhere in the city, as pupils with a specific SEND may need to travel to other settings which are not necessarily within their immediate local area.

Planning Reform – new nationally set Infrastructure Levy

- 1.15 Details of a new nationally set 'Infrastructure Levy' were published in 2020 in the government's White Paper, 'Planning for the Future' with further details provided in the Levelling Up and Regeneration Bill. The government has said that it should see at least as much money raised to pay for local infrastructure and affordable housing as by the existing system of developer contributions in the planning process which would be scrapped.
- 1.16 Instead of negotiated Planning Obligations and the separate, locally set CIL, the government is proposing to introduce a single, nationally set 'Infrastructure Levy' as a proportion of the sale value of a development, above a minimum threshold. The aim is to raise more money for infrastructure and deliver more affordable housing whilst removing the delay and uncertainty that is considered inherent in negotiated agreements. Further details of how and when this replacement levy will be introduced are awaited. In the meantime, the current S106 requirements remain. Even when replaced, there will still be the need for the Council to monitor and administer existing Planning Obligations.

2.0 Planning Obligations Report

Local Plan Policies

- 2.1 Nottingham City's Local Plan sets out the Council's policies and proposals for development and the use of land in its area. The Local Plan also sets out why and when Planning Obligations may be required in order to ensure that a development proposal is in accordance with the Local Plan.
- 2.2 In Nottingham the Local Plan comprises of the following;

Part 1 (ACS) Part 2 (LAPP) Nottingham City Aligned Core Land and Planning Policies Document -Strategy - ACS (2014) LAPP (2020) Broxtowe Borough Nottingham City **Gedling Borough** land and **Nottingham City** Aligned Core Strategies planning Part 1 Local Plan policies **Development Plan** Document Local Plan Part 2 Adopted September 2014 January 2020 Gedling & Correst Nottingham City Council

- 2.3 The ACS includes a suite of strategic policies to deliver sustainable development in the City to 2028. In particular, Policy 19: Developer Contributions sets the general context for the Council to secure Developer Contributions as a result of development. This document is currently under review. For the latest position on the review please visit Greater Nottingham Planning Partnership web page at https://www.gnplan.org.uk/. The Local Plan is monitored by way of an annual Authority Monitoring Report.
- 2.4 In the LAPP Policy IN4: Developer Contributions sets the context for how planning agreements will be negotiated to support necessary infrastructure. <u>Table 1</u> sets out the contributions that will be negotiated using the relevant Local Plan policies and details how these contributions are calculated, and where and what the contribution will be used for. It is also necessary to ensure that 'spend by' dates are met, to guarantee the Council is not at risk of exceeding the deadlines enabling developers to claw back these funds.

Type of Contribution	Related Local Plan Policy	Quantum of development/ calculations	In S106 Estimator	What are the contributions used for?	Where are contributions used?
Employment and training	Policy EE4: Local Employment and Training Opportunities	All schemes with build cost of over £1million.		 Contributions are used on a variety of initiatives to help secure employment for city residents. These can include; providing a skilled bank of operatives to match to vacancies, apprenticeships, and work experience opportunities – also providing upskilling when identified to aid career progression assisting residents with barriers into work access opportunities through the provision of employment support, training qualifications and PPE assisting developers / contractors to maximise opportunities and benefits for city residents and environment through their Corporate Social Responsibility agendas 	Employment and training opportunities are on development sites however other initiatives may be elsewhere in the city, for example Job Fairs, community engagement events, employability workshops, accredited training providers and sector- based work academy programmes.
				A percentage of contributions are also invested into the specialist team within the Nottingham Jobs service who align appropriate Developer Contributions with all Employment & Skills initiatives.	

Table 1: Details of each type of the infrastructure, related Local Plan policies and further details

Type of Contribution	Related Local Plan Policy	Quantum of development/ calculations	In S106 Estimator	What are the contributions used for?	Where are contributions used?
Open space including public realm	 Policy EN2: Open Space in New Development Policy EN3: Playing Fields and Sports Grounds relevant site allocations 	All major planning applications for residential and B1 commercial developments over 1,000 sq m of floorspace. On site open space is calculated based on the average number of residents or workers likely to be accommodated on the site based on the size of housing or the type of commercial development. Alternatively, financial contributions are based on the per capita cost of maintaining the City's main parks, which is annually revised (see <u>Annual update of Open</u> <u>Space costs</u>).	S106 0000 0000 0000	The creation of new or enhanced open space within the city. This could be in the form of on- site provision with the developer providing the land and equipment or a contribution to provide improvements to existing open space/public realm or could be a combination of on-site provision and a financial contribution. Within the City Centre there are reduced opportunities to enhance existing open space and so contributions could be used towards enhanced public realm or alternatively enhancing open space outside of the city centre.	Determined locally in consultation with Ward Councillors.
Drainage and flood protection	Policy CC3: Water relevant site allocations	Major development where required to make development acceptable in planning terms. The need arising from the development will be determined by the scale and nature of the development on a case by case basis.	×	To mitigate against the impact of flooding from the development where necessary.	Locally or further along water courses, determined on a case by case basis.

Type of Contribution	Related Local Plan Policy	Quantum of development/ calculations	In S106 Estimator	What are the contributions used for?	Where are contributions used?
Community facilities	Policy LS5: Community Facilities	Major development where required to make development acceptable in planning terms. The need arising from the development will be determined by the scale and nature of the development on a case by case basis.	*	To fund new or enhanced community facilities that are required as a result of development.	Locally, determined on a case by case basis.
Highway/ Transport	 Policy TR1: Parking and Travel Planning Policy TR2: The Transport Network relevant site allocations 	Major development where required to make development acceptable in planning terms. The need arising from the development will be determined by the scale and nature of the development on a case-by- case basis.	×	Section 106 Highway/Transport contributions generally go towards local transport/highway provisions outside developments, such as pedestrian crossings, signalised junctions, public realm improvements. Contributions have also gone towards public transport, pedestrian, cycling and rights of way improvements locally, which can link citywide and encourage sustainable travel. Planning Obligations can also be used to ensure a travel plan is Agreed for a development.	Contributions are generally used for improvements in the vicinity of the development (e.g. new bus stops or pedestrian crossings that serve a new development), although for provisions such as improved frequency of bus services, this may extend further within the City area. There may also be examples where development outside of the City will attract contributions to be spent on transport improvements within the City for example improvements to a bus service.

Type of Contribution	Related Local Plan Policy	Quantum of development/ calculations	In S106 Estimator	What are the contributions used for?	Where are contributions used?
Education	Policy LS5: Community Facilities	Residential development (excluding Purpose Built Student Accommodation). For education on sites of 10 or more dwellings (excluding 1 bed dwellings) the number of primary and secondary school places likely to be required is calculated based on the size and type of housing on the site. This number is then multiplied by the average cost of a school place, plus an additional amount for potential SEN places. The National School Delivery Cost Benchmarking report: Primary, Secondary and SEN Schools, June 2019 (or such update or other Department for Education (DfE) recognised report as may replace or supersede it), is used as the basis for calculating Education Contributions.		 Contributions are used for new or enhanced education facilities, to accommodate pupil growth. Contributions could be used for a number enhancement including a) Providing additional school places b) Providing new schools or school buildings c) Adapting, extending or enhancing existing school buildings d) Improving school grounds, sports and physical education facilities e) Developing, improving or extending SEND facilities (or other non-mainstream projects) in a special school, within a mainstream school or as separate unit. 	 Education contributions are usually invested in one or more of the primary and/or secondary schools in the local 'planning area' Planning areas are groups of local schools and are structured to reflect local circumstances, such as geographical location / close proximity, parental preference and pupil movement. Education contributions could also be invested in developing or enhancing SEND provision anywhere in the city, as pupils with a specific SEND may need to travel to other settings which are not necessarily within their immediate local area.

Type of	Related Local	Quantum of development/		What are the contributions	Where are contributions
Contribution		calculations	Estimator	used for?	used?
Affordable housing	Policy HO3: Affordable Housing	Non Student - Major planning applications for residential development. 10% of homes on schemes 10-14 properties should be affordable and 20% on schemes of 15+ homes or sites or more than 0.5 Ha. If on site housing isn't provided a financial contribution can be made based on local house prices (see <u>Updated costs</u>). Student – same calculations as above but the number of units is calculated by dividing the total number of PBSA bedspaces by 5 (see <u>Updated costs</u>).		Where affordable housing cannot be delivered on site (for student development this is the assumption), a Commuted Sum can be accepted instead. These sums can then be redeployed by the Council in the delivery, development or acquisition of affordable homes, including through gifting or funding to other registered providers of social housing.	On site provision where developers provide in kind affordable housing. Where financial contributions are received then the money is spent citywide, determined on a case by case basis taking into account the availability of suitable sites and housing need. Financial contributions from student development is the preferred mechanism to secure affordable housing rather than on site due to the potential for conflict with residents with different housing needs and lifestyles. There may however be opportunities for onsite provision to be
Other	Policy IN4: Developer Contributions allows for the Council to seek contributions that are considered necessary to make developments acceptable.	Major development where required to make development acceptable in planning terms. The need arising from the development will be determined by the scale and nature of the development on a case by case basis.	*	Other examples of Developer Contributions could include public art, carbon offsetting and renewable energy mitigation and air quality improvements. However all contribution must meet the requirements of the legislation.	made in certain cases. Locally, determined on a case by case basis.

2.5 Other Developer Contributions may be necessary to make developments acceptable in planning terms and may include for example heritage enhancement and protection, supporting policing/crime reduction, air quality measures or reducing carbon. Overall, the Planning Obligation requirements will be determined by the scale and nature of the development on a case-by-case basis.

Supplementary Planning Documents/Guidance

- 2.6 Supplementary Planning Documents (SPDs) provide further detail and explanation to support policy in the Nottingham City Local Plan. SPDs are a Material Consideration in making decisions on planning applications.
- 2.7 Those guidance documents, which currently set out further details including the financial contributions the Council will seek are set out in Table 2.

Table 2: Infrastructure with associated Supplementary Planning Document/Guidance

Infrastructure	Supplementary Planning Document/Guidance
Open Space	The Provision of Open Space in New Residential and Commercial Development.
Affordable Housing	 <u>Affordable Housing and Developer</u> <u>Contributions</u>. <u>Affordable Housing Contributions arising from</u> <u>Purpose Built Student Accommodation</u>.
Education	Education Contributions from Residential Developments.

2.8 The cost for each type of infrastructure is reviewed on an annual basis on or around 1 April each year with details found on the Council's web site <u>www.nottinghamcity.gov.uk/s106-costs</u>. In addition, other SPDs are planned that will add further guidance to Local Plan policy, with some also setting out additional financial contributions that the Council will seek. The Council has a dedicated web page containing further details on Section 106 available at <u>www.nottinghamcity.gov.uk/s106</u>.

S106 Estimator Tool

- 2.9 To help make the process of determining S106 open and transparent, Nottingham City Council has produced a tool to give a summary of likely financial contributions for the following infrastructure;
 - Affordable Housing
 - Open Space
 - Education; and
 - Employment & Training



2.10 The <u>S106 Estimator</u> calculates the following contributions that the Council may seek, dependent on the type of development (see Table 3).

Type of Scheme	Affordable Housing	Open Space	Employment & Training	Education
Residential - non student	\checkmark	\checkmark	\checkmark	\checkmark
Residential - Purpose Built Student	~	\checkmark	~	×
Commercial	×	\checkmark	\checkmark	×

Table 3 Infrastructure contributions calculated in the S106 Estimator

2.11 This is a working tool to help developers understand the likely contributions that the Council will seek. It cannot be a comprehensive assessment of all Developer Contributions that the Council may request considering a full evaluation of a planning application taking into account all Material Considerations. For example, the Council may seek contributions towards flood mitigation or public transport improvements determined on a case by case basis and these are not calculated in the estimator. Further details can be found by visiting the S106 Estimator web page www.nottinghamcity.gov.uk/s106-estimator.

Use Class Order Changes

2.12 Since the adoption of the Local Plan, the government has made significant changes to the Use Class Order in 2020/2021. The Council has prepared a Statement on Use Class Changes which sets out how policies in the Local Plan and Supplementary Planning Documents that refer to specific use classes can be applied in light of these changes. The Council will continue to seek Developer Contributions in line with the adopted Local Plan and SPDs.

Viability

2.13 If an applicant considers there to be issues of viability due to the level of contributions being sought which would render a proposal undeliverable, they are required to submit robust viability assessment. Such assessments will be independently examined before the scale and nature of any reduction is Agreed. It is expected that the developer will pay for this independent assessment. Where it is found that normal requirements (on site provision of infrastructure or financial contribution) would make the scheme unviable and the application is still recommended for approval without a policy compliant Planning Obligation, the application will be determined by the Planning Committee with an officer report setting out clearly the reasons for any reduction in contributions.

Infrastructure Funding Statement Requirements

- 2.14 On the 1st September 2019, the Community Infrastructure Levy (Amendment) (England) (No. 2) Regulations 2019 were published. This introduced a new requirement into the Community Infrastructure Levy Regulations 2010 ('the Regulations') for all Charging Authorities to publish a document, before the 31st December each calendar year, known as 'the annual infrastructure funding statement'. An extract of the legislation is provided in Appendix 1 with Appendix 2 setting out a list of schedule requirements for the IFS.
- 2.15 As Nottingham City does not currently have a Community Infrastructure Levy, this document only needs to contain a 'Developer Contribution report about Planning Obligations in relation to the previous financial year. The document must be published on the Council's website -<u>https://www.nottinghamcity.gov.uk/ifs</u> where further information and previous IFSs can be found.
- 2.16 In addition, the IFS also provides an update on financial contributions collected through Planning Obligations. This includes details of new Planning Obligations which were **Agreed** upon during the reported year, the amount of money, which was **received** during the reported year, the monies which have either been allocated or expended (**spent**) within the reported year, and the amount of monies **retained** at the end of the reported year. The report also gives a breakdown of any non-monetary agreements (Agreed or provided in the reporting year).
- 2.17 Further to these statutory requirements the government recommends that local authorities also publish the raw data that informs the IFS. It is not a statutory requirement to release this data however; going forward it is hoped that improved procedures and reporting will allow this in future reporting years.

3.0 Headline Figures

Summary of Developer Contributions

- 3.1 This sections provides an update on financial contributions collected through Planning Obligations, including;
 - details of new Planning Obligations which were **agreed** upon during the reported year
 - the amount of money which was **received** during the reported year
 - the monies which have either been **spent** (**expended**) within the reported year
 - the amount of monies **retained** at the end of the reported year; and
 - the report also gives a **breakdown of any non-monetary** agreements.

Monetary Contributions

3.2 Set out below in Table 4 are the headline financial contributions Agreed from Planning Obligations for the reporting period. The followings tables have been colour coordinated to show how they link so for example the 'Total money to be Agreed through Planning Obligations in 2021/22' is broken down into each type of infrastructure in Table 5.

Table 4: Monetary Contributions

	Revenue (£)	Table for further details
Total money Agreed through Planning Obligations in 2021/22	9,327,075	Table 5
Total money received through Planning Obligations (whenever Agreed) in 2021/22	2,162,199*	Table 6
Total money, received through Planning Obligations (whenever Agreed), spent in 2021/22	757,814*	Table 7
Total money, received through Planning Obligations (whenever Agreed), retained at the end of 2021/22 ¹	10,563,257	Table 13
Total money, received through Planning Obligations (whenever Agreed), retained at the end of 2021/22 as 'Commuted Sums' for longer term maintenance .	n/a	n/a

* Includes top slice admin/monitoring fee.

Monetary Contributions – Provided (Agreed) in 2021/22 per category

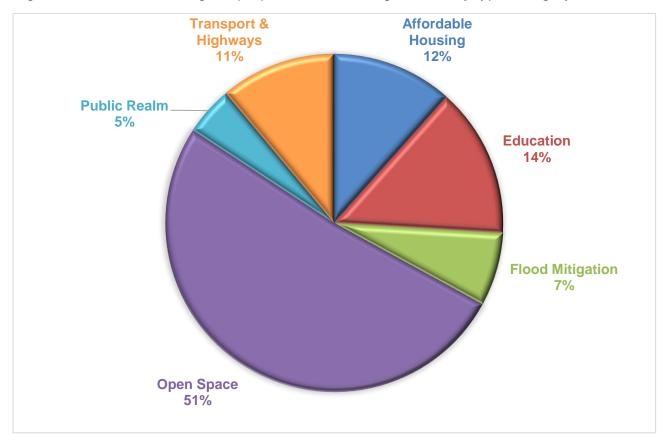
3.3 Set out in Table 5 is a breakdown of the potential money that was Agreed from Planning Obligations per category broken down by capital and revenue contributions. It should be emphasised that these sums will only be realised if the Planning Permissions are implemented and the developments reach the required payment Triggers. Figure 1 also shows the breakdown of monies Agreed in the reporting year.

¹ excluding 'Commuted Sums' for longer term maintenance

Table 5: Monies Agreed in 2021/22 per category

Type of Infrastructure	Capital	Revenue	Grand Total
Affordable Housing	994,659		994,659
Education	1,232,980		1,232,980
Flood Mitigation	603,000		603,000
Open Space	4,405,360		4,405,360
Public Realm	401,000		401,000
Transport & Highways	950,000		950,000
Employment & Training		740,076	740,076
Grand Total	8,586,999	740,076	9,327,075

Figure 1: Pie chart showing the proportion of S106 agreement by type/category



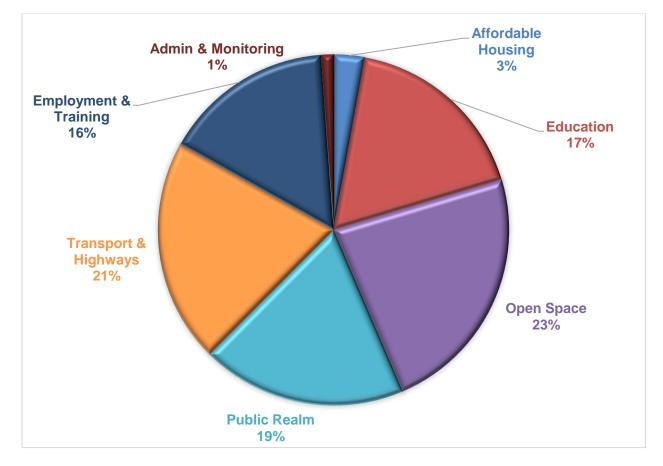
Monetary Contributions – Received (paid) in 2021/22 per category

3.4 Set out below in Table 6 is a breakdown of the money that was received from Planning Obligations per category in the reporting year. This will include monies Agreed in previous years but received within the reporting year. Figure 2 also shows the breakdown of monies received in the reporting year by infrastructure type.

Table 6 Monetary Contributions – Received in 2021/22 per category

Item of Infrastructure	Amount (£)
Affordable Housing	61,396
Education	379,072
Flood Mitigation	0
Open Space	501,573
Public Realm	408,907
Transport & Highways	446,155
Capital Total	1,797,104
Employment & Training	340,075
Admin & Monitoring	25,021
Revenue Total	365,096
Overall Total	2,162,199

Figure 2: Pie chart showing the proportion of infrastructure monies received.



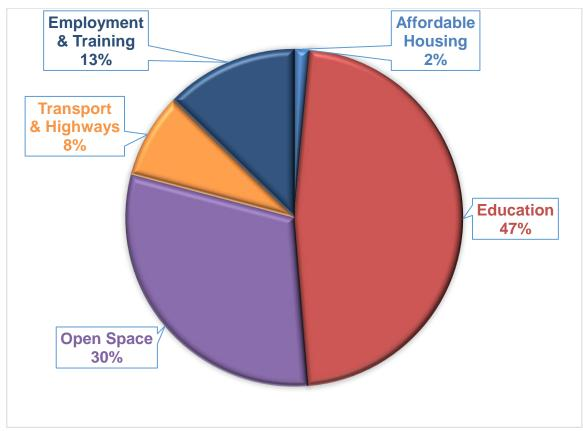
Developer Contributions spent (expenditure) in 2021/22 per category

3.5 Set out below in Table 7 is a breakdown by infrastructure type of the money spent in 2021/22 (whenever Agreed). Figure 3 shows the proportion of monies spent by infrastructure type.

Table 7: Monies spent in 2021/22 per category

Row Labels	Capital	Revenue	Grand Total
Affordable Housing	11,220		11,220
Education	357,791		357,791
Flood Mitigation	0		0
Open Space	230,636		230,636
Public Realm	0		0
Transport & Highways	61,850		61,850
Employment & Training		96,318	96,318
Admin & Monitoring		0	0
Grand Total	661,496	96,318	757,814

Figure 3: Pie chart showing the proportion of monies spent by infrastructure type



- 3.6 Councils are required to report sums transferred to external organisations. There are no examples in this report year.
- 3.7 Detailed below in <u>Table 8</u> are items of infrastructure on which money received through Planning Obligations (whenever received) has been spent in 2021/22, and the amount of money, received through Planning Obligations, spent on each item. Note that some capital projects are carried out over longer periods than and not just within the reporting financial year.

Table 8: Items of infrastructure on which money received through planning agreements (whenever received) has been **spent** in 2021/22

Item of Infrastructure	Amount (£)
Affordable Housing	
127086 - Beckhampton New Build Development	11,220
Education	
127077 - Fernwood Primary & Nursery	95,441
127490 - Djanogly Strelley Academy	33,179
127591 - Specialist Primary Provision (correction to prior year	-21,667
funding mix)	
300290 - Oakwood Academy	15,000
300291 - Seely Primary	97,264
300418 - Welbeck KS2 Space	40,000
300733 - Walter Halls Primary	98,574
Open Space	
15445 - Sunrise Nature Reserve	1,660
21327 - Victoria Embankment Memorial Garden	5,301
21329 - Whitemoor Nature Reserve (correction to prior year	-1,397
funding mix)	
21411 - Lenton Recreation Ground / Grove Road Trees	1,456
21865 - Broxtowe Country Park / Strelley Recreation Ground	77,819
21872 - Queen's Walk Recreation Ground	899
21876 - Valley Road Park & Play Area	3,400
24826 - Bulwell Bogs	7,060
24891 - Coppice Park	7,525
24897 - Victoria Embankment HLF	18,129
24899 - Arkwright Walk Park	2,000
24899 - Arkwright Walk Park	5,308
24901 - Iremonger's Pond	175
24902 - Trees in Area 8	2,550
27173 - Pirate Park	4,784
27176 - Robin Hood Chase Gym	6,614
27179 - Ronald Street, Lenton Rec Ground & Radford Rec	795
27189 - Martin Pond Nature Reserve	22,856
Public Realm	
300512 - Great Freeman Street	63,702
Transport	
126817 - Russell Drive Crossing	61,850
Grand Total	661,496

Non-Monetary Contributions

3.8 Set out below in <u>Table 9</u> are the non-monetary contributions that were agreed in the reporting period. These are often referred to as in-kind contributions and could include for example, affordable houses provided on site by a developer.

Table 9: Non-Monetary Contributions

Total number of affordable housing units to be provided through planning agreements Agreed in 2021/22.	0
Total number of affordable housing units, which were provided through planning agreements (whenever Agreed) in 2021/22 ² .	9
Total number of school places for pupils to be provided through planning agreements Agreed in 2021/22.	0
Total number of school places for pupils, which were provided through planning agreements (whenever Agreed) in 2021/22 ³ .	0

3.9 In addition other non-monetary contributions can be secured through Planning Obligations. In the reporting period there are no in-kind open space provision secured by Planning Obligations.

Example of Infrastructure Funding by Developer Contributions

3.10 On the following pages are some examples of the type of projects that have been supported by Developer Contributions in the reporting year 2021-22 (see <u>Table 10</u>).

² Not a regulatory requirement but it is suggested that authorities, for clarity and transparency, report on this.

³ Also not a regulatory requirement but it is suggested that authorities, for clarity and transparency, report on this item.

Table 10: Examples of Infrastructure provided via S106 agreements

Infrastructure	Details	Photo
Affordable Housing	On a new residential development off Woodyard Lane (now known as Softwood Mews) 9 affordable houses were provided, these comprise of 5 social rent purchased by the Council and another 4 shared ownership.	
Highway Improvements	Improvements to pedestrian access were carried using S106 contributions from a new Purpose Built Student Accommodation known as Straits Village on Great Freeman Street.	

Employment and Training	The Employment & Training contributions on The Vantage (Purpose Built Student Accommodation) development helped over 70 Nottingham residents secure employment on site – ranging from entry level positions through to senior management level. Apprenticeships were also created and supported in a variety of trades and further training opportunities were provided to city residents to increase their skillset, through their contribution on the development and further enhance their ongoing career prospects.	<image/>
Education	 S106 funding for education has been used to develop a specialist resource provision at Fernwood Primary School. This is one of a range of measures developed by the Council in partnership with schools, to support settings to be inclusive and to ensure that children with additional needs can thrive. The specialist provision at Fernwood supports pupils with high level, complex needs, primarily related to autism and is a highly valued addition to the education offer at the school. 	<image/>

Other Infrastructure Funded by Planning Agreements in 2021/22

3.11 The regulations require that details are set out of additional infrastructure funded by Planning Obligations in the financial period 2021/22. However, as there are none of this type there is nothing to report. <u>Table 11</u> confirms there was no additional infrastructure funded by Planning Obligations in the financial period 2021/22.

Table 11: Additional infrastructure funded by Planning Obligations in the financial period 2021/22

Infrastructure Project/Type	Planning Agreement receipts spent
Nothing to report	N/A

Other Expenditure of Planning Obligation Receipts in 2021/22

3.12 The regulations require that details are set out of the total amount of money received through Planning Obligations (whenever Agreed and money received), spent in 2021/22 on repaying money borrowed, including any interest, and details of the items of infrastructure which that money was used to provide (wholly or in part). For Nottingham this is zero as the Council does not borrow ahead of receipt (see <u>Table 12</u>). Decisions are not taken until the sums are in hand.

 Table 12: Other expenditure of Section 106 receipts in 2021/22

Infrastructure item	Planning agreement spent repaying money borrowed
Nothing to report	N/A

S106 Monitoring and Administration Costs

- 3.13 It is important that Planning Obligations are monitored to ensure compliance and the required infrastructure is provided. The Community Infrastructure Levy (Amendment) (England) (No.2) Regulations 2019 now allow Councils to charge a monitoring fee through S106 planning agreements, to cover the cost of the monitoring and reporting on delivery of that S106 agreement as described above. Monitoring fees can be used to monitor and report on any type of planning agreement, for the lifetime of that agreement. However, monitoring fees should not be sought retrospectively for historic agreements. Councils must report on monitoring fees in their IFS.
- 3.14 The Regulations allow monitoring fees to be either a fixed percentage of the total value of the Planning Obligation or individual agreement; or could be a fixed monetary amount per agreement; or Councils may decide to set fees using other methods. However, in all cases, monitoring fees must be proportionate and reasonable and reflect the actual cost of monitoring.

3.15 All Planning Obligations require monitoring on a regular basis to determine whether any triggers for payment have been reached. These trigger points can include for example commencement, completion or occupation of development. It is only when these triggers are reached that contributions are required to be paid. Although the onus is on developers informing the Council when these triggers are met, this is not always the case and these often have to be followed up.

To cover some of the cost of monitoring and administering S106 agreements, Nottingham City Council takes 3% topslice of financial contributions to a maximum of £5,406 (2021/22) subject to the maximum cost increasing in line with the Retail Price Index each year on 1 April (see www.nottinghamcity.gov.uk/s106-costs).

3.16 The total amount of money, received through Planning Obligations (whenever Agreed and money received), spent in 2021/22 in respect of monitoring (including the preparation of the Planning Obligation report for this Infrastructure Funding Statement) in relation to the delivery of Planning Obligations was £13,510 This does not show the direct spend for staff resources in relation to monitoring of S106 nor does it take into account the full cost of monitoring and administration of Planning Obligations by the Council either within planning, legal, finance or any of the spending departments. The Council is looking to examine the full cost of monitoring and administration of Planning Obligations and will be reviewing the fees to ensure that they are proportionate and better reflect the actual cost of monitoring and administration and could be utilised to improve the overall Planning Obligations process.

Forecasting

3.17 National guidance suggests that councils should consider reporting on estimated future income where possible. The Council will look at the feasibility of incorporating forecasting of developer contributions within future versions of the IFS.

Planning Obligation receipts retained (Allocated and unallocated)

- 3.18 The total sum of Planning Obligation monies retained at the end of 2021/22 was £10,563,257. The sum of £4,111,269 was already allocated to projects as shown in <u>Table 13</u> and <u>Table 14</u>. A further £6,451,988 was unallocated at the 31 March 2022. Of this, £4,667,204 was received prior to 2021/22, and £1,784,784 was received in year.
- 3.19 The total amount of money, received under any Planning Obligations in any year, which had been Allocated (to an infrastructure project or type) for spending by the end of 2021/22 but which had not been spent: **£3,761,769**.

3.20 Allocation of Developer Contributions to projects can take some time. Developer Contributions are not always the sole funding for projects, especially within Affordable Housing, Education and Open Space, and the development of projects and assembly of a complete funding package can take time to put in place. In addition, spending departments are sometimes awaiting receipt of other Developer Contributions or other funding sources in order to combine them for particular projects. <u>Table 13</u> show the detailed breakdown of the monies retained at the end of 2021/22.

Monies retained at the end of 2021/22	Allocated as at 31/03/22, but not yet spent at that date	Unallocated as at 31/03/22 (received prior to 2021/22)	Unallocated as at 31/03/22 (received during 2021/22)	Total
Affordable Housing	468,780	1,125,140	61,396	1,655,316
Education	1,305,158	1,722,714	199,559	3,227,431
Flood Mitigation	0	0	0	0
Open Space	1,921,823	477,930	336,510	2,736,264
Public Realm	0	3,483	408,907	412,390
Transport & Highways	66,008	1,045,400	446,155	1,557,563
Capital	3,761,769	4,374,667	1,452,527	9,588,963
Employment & Training	349,500	292,537	269,421	911,458
Transport & Highways	0	0	0	0
Revenue	349,500	292,537	269,421	911,458
Total	4,111,269	4,667,204	1,721,948	10,500,421
Admin & Monitoring	0	37,815	25,021	62,836
Total	4,111,269	4,667,204	1,784,784	10,563,257

Table 13: Monies retained at the end of 2021/22

3.21 Summary details of the infrastructure projects or items to which receipts from Planning Obligations, whenever collected including 2021/22, have been Allocated (but not spent) and the amount Allocated to each item can be found in <u>Table 14</u>. It should be noted that these Allocations do not always represent the total cost of the projects. Some of the project budget may have been spent in previous years and some may be spent in future years. Many projects use Developer Contributions in combination with other grants, contributions and resources.

Table 14: Planning Obligations, whenever collected including 2021/22, Allocated (but not spent)

Infrastructure Item	Sums allocated but not yet spent
Affordable Housing	468,780
127086 - Beckhampton new build scheme	428,780
300249 - Laura Chambers Lodge	40,000
Education	1,305,158
125389 - Fernwood Primary School	3,355
127077 - Fernwood Academy	142,268
127077 - Fernwood Primary Special - Expansion	118,643
127490 - Djanogly Strelley Academy Special Provision	746,134
127591 - Specialist Primary Provision	244,260
300291 - Seely Primary	114
300418 - Welbeck Primary KS2 learning space	50,383
Open Space	1,921,823
113465 - Mountfield Drive / Hazel Hill Park Imps	2
113468 - Lincoln Street Park Improvements	3,059
115318 - Astley Drive Playground	600
115445 - Sunrise Nature Reserve	2,912
115447 - Lincoln St / Japonica Drive	4,424
115450 - Hucknall Walkway Improvements	553
115451 - Right Track CC - New Play Area	2,613
118554 - Victoria Park & St Mary's Rest Garden	51,331
119238 - King Edward Park Improvements	40,000
121327 - Victoria Embankment Memorial Garden incl. WW1 Memorial.	84,843
121331 - Stockhill Park	21,918
121332 - Stockhill Circus Allotments	4,500
121408 - Wollaton Park Tree Works	1,151
121410 - Wollaton Park Walled Garden	10,469
121411 - Lenton Rec / Grove Road Trees	15,772
121863 - Melbourne Park	5,840
121865 - Broxtowe Country Park and Strelley Recreation	244,060
Ground.	
121866 - Moorfield Allotments	467
121870 - Peggy's Park & Play Area	49,231
121872 - Queen's Walk Recreation Ground	43,770
121874 - Western Boulevard (Trafford Gardens Play Area)	3,475
121876 - Valley Road Park & Play Area	47,828
123424 - Torvill Drive Play Area	3,580
123867 - Footpath resurfacing at Forest Rec and at Waterloo Promenade & Waterloo Rd	58,332

Infrastructure Item	Sums allocated but not yet spent
123868 - Victoria Embankment Memorial Gardens improvement works including restoration of the war memorial	15,198
123869 - Mill and Windmill Allotments	7,102
124826 - Bulwell Bogs	14,750
124888 - Colwick Country Park	73,149
124889 - Play area improvement at Marmion Park.	5,000
124891 - Coppice Park	20,132
124894 - Trees on parks & open spaces in Area 6	11,463
124897 - Victoria Embankment HLF bid	100,000
124899 - Arkwright Walk Park	44,842
124900 - Locksley Play Area, Clifton	2,000
124901 - Iremonger's Pond	2,051
124902 - Trees Area 8	52,816
125959 - City Centre Open Space & Trees.	20,338
125960 - Improvements to Southglade Park	1,047
125961 - Bilborough Park Improvements	21,357
125962 - Green's Mill Park	4,319
125963 - Whitemoor Park	14,076
125964 - Northern Cemetery	19,647
125965 - Green's Allotment fencing	7,887
125965 - Marmion Park	20,000
125967 - Shipstone Street Play Area	17,028
125968 - Independent Street Park	23,112
125969 - Forest Recreation Ground	11,861
125970 - Area 4 Trees	43,575
125971 - Area 2 Trees	61,081
125972 - Area 2 Trees	5,273
126063 - Area 4 Trees	4,020
126064 - Area 2 Trees	819
126082 - Area Aspley, Bilborough, Leen Valley Trees	20,000
126083 - Dales, Mapperley, St Anns Trees	25,000
127169 - Quarry Holes Nature Reserve	4,863
127170 - Woodfield Road Park	25,000
127171 - Amesbury Circus Play Area	25,000
127172 - Tree Works (Aspley)	20,000
127173 - Pirate Park	12,306
127174 - Camelot Ave / Hood Street Play Area / Carrington Under-pass	3,386
127175 - Lenton Rec Ground	32,808
127176 - Robin Hood Chase Gym	15,000
127177 - Allotment Improvements	20,000
127178 - St Anns Trees	12,078
127179 - Ronald Street, Lenton Rec Ground and Radford	132,270

Infrastructure Item	Sums allocated but not yet spent
127180 - Radford & Park - Trees	6,864
127181 - John Carroll Open Space	9,470
127182 - Sandpiper Way Park	10,000
127183 - Arboretum	20,000
127184 - Wallen Street	20,000
127185 - Bobber's Mill Playground	5,000
127186 - St Peter's Churchyard	5,532
127187 - Arboretum Trees	12,000
127189 - Martin Pond Nature Reserve	150,290
ALP1952 - Southglade - Skate Park Footpath	4,000
Chediston Vale - Fencing / Art Project	3,289
Tree planting on Forest Recreation Ground	3,000
Transport & Highways	66,008
125445 - Walking and cycling improvements at Nottingham Science Park	30,432
126817 - Pedestrian crossing & bus stops on Russell Drive	35,576
Grand Total	3,761,769

Other Allocated receipts from Planning Obligations

3.22 This section sets out additional information on expenditure of Planning Obligation receipts, the following sums are revenue expenditure, so are not infrastructure. In 2021/22, £96,318 was spent on Employment & Training and Transport, as outlined in <u>Table 15</u>. At the end of the financial period, the sum of £911,458 was held for Employment & Training.

Table 15: Other Allocated receipts from Planning Obligations

Revenue Expenditure funded through Planning Obligations	Sum
Employment & Training Total	96,318
Staffing costs	35,344
Training & related expenditure	60,973
Revenue Total	96,318

Employment & Training (sums spent in 2021/22 outlined above):

3.23 Developer Contributions are utilised by developers and subcontractors on each site by engaging in training and upskilling. Training is conducted by approved providers to enable the local workforce to increase their employability with courses that meet industry requirements. In addition to this training, upskilling opportunities paid through contributions allow contractors to uptake apprenticeships and NVQs at all levels to enable local people to broaden their skills and earning potential.

3.24 A percentage of contributions made by developers are also invested into a team of staff embedded within the Nottingham Jobs service which work to recruit local people to site opportunities, arrange training plans for residents and work with developers and contractors to maximise sites corporate social responsibility plans for benefit Nottingham's citizens and economy.

Appendix 1: The Regulatory Requirements for Infrastructure Funding Statements

The Community Infrastructure Levy (Amendment) (England) (No.2) Regulations 2019

Regulation 121A states:

Clause	Details
1	Subject to paragraph (2), no later than 31st December in each calendar year a Contribution Receiving Authority must publish a document ('the annual infrastructure funding statement') which comprises the following;
1a)	a statement of the infrastructure projects or types of infrastructure which the charging authority intends will be, or may be, wholly or partly funded by CIL (other than CIL to which regulation 59E or 59F applies) ('the infrastructure list');
1b)	a report about CIL, in relation to the previous financial year ('the reported year'), which includes the matters specified in paragraph 1 of Schedule 2 ('CIL report');
1c)	a report about Planning Obligations, in relation to the reported year, which includes the matters specified in paragraph 3 of Schedule 2 and may include the matters specified in paragraph 4 of that Schedule ('section 106 report').
2	The first annual infrastructure funding statement must be published by 31st December 2020.
3	A Contribution Receiving Authority must publish each annual infrastructure funding statement on its website.

Appendix 2: List of Schedule 2 requirements for Section 106 Report of Infrastructure Funding Statements

Reporting requirement (Schedule 2, Paragraph 3 and (optional) 4)			
3a)	the total amount of money to be provided under any planning obligations* which were entered into during the reported year;		
3b)	the total amount of money under any planning obligations* which was received during the reported year;		
3c)	the total amount of money under any planning obligations* which was received before the reported year which has not been allocated by the authority;		
3d)	 summary details of any non-monetary contributions to be provided under planning obligations* which were entered into during the reported year, including details of— i. in relation to affordable housing, the total number of units which will be provided; ii. in relation to educational facilities, the number of school places for pupils which will be provided, and the category of school at which they will be provided; 		
3e)	the total amount of money (received under any planning obligations*) which was allocated but not spent during the reported year for funding infrastructure;		
3f)	the total amount of money (received under any planning obligations*) which was spent by the authority (including transferring it to another person to spend);		
3g)	in relation to monies (received under planning obligations*) which were allocated by the authority but not spent during the reported year, summary details of the items of infrastructure on which the money has been allocated, and the amount of allocated to each item;		
3h)	 in relation to monies (received under planning obligations*) which were spent by the authority during the reported year (including transferring it to another person to spend), summary details of— the items of infrastructure on which monies (received under planning obligations*) were spent, and the amount spent on each item; the amount of monies (received under planning obligations*) spent on repaying money borrowed, including any interest, with details of the items of infrastructure which that money was used to provide (wholly or in part); the amount of monies (received under planning obligations*) spent in respect of monitoring (including reporting under regulation 121A) in relation to the delivery of planning obligations*. 		
3i)	the total monies (received under any planning obligations*) during any year which were retained at the end of the reported year, and where any of the retained monies have been allocated for the purposes of longer term maintenance ('Commuted Sums'), also identify separately the total amount of Commuted Sums held.		

Glossary

Throughout the IFS the terms below have the following meaning:

Term	Definition
Agreed	Contributions that have been agreed within a Planning
	Obligation. Contributions may not have been
	collected/delivered and if the relevant planning permission
	is not implemented, they will never be received.
Allocated	Planning Obligations retained by the Council which have,
	or knowingly will be, used to fund a specific infrastructure
	project or infrastructure type. 'Allocated' also includes
	sums which will knowingly be passed to an external
	organisation.
Contribution	A council to which a sum (or non-monetary contribution) is
Receiving	required to be paid under a Planning Obligation entered
Authority	during the reported year.
Commuted Sum	A financial payment made, in accordance with a Planning
	Obligation, by a developer towards the provision of, a
	Developer Contribution, for example, affordable housing.
Development	The carrying out of building, engineering, mining or other
	operations in, on, over or under the land; or the making of
	any material change in the use of any buildings or other
	land, as defined in the Town and County Planning Act 1990 as amended. Unless it is defined under the Act as
	'permitted development', Planning Permission is required for the carrying out of any development of land.
Developer	A collective term used to refer to financial and non-financial
Contributions	requirements which have been secured by a "Planning
Contributions	Obligation
Infrastructure	Means not only physical infrastructure such as roads but
	also other provision that is directly required as a result of
	development and may for example include open space,
	affordable housing and education provision.
Material	A factor or factors which a local planning authority may
Consideration(s)	take into account in making a decision on a planning
	application before it. In certain circumstances, such a
	factor, or a combination of them, may be sufficient to lead
	the Council to determine the application other than in
	accordance with the provisions of the development plan.
	Where that occurs, the factor or factors involved must, by
	law, be genuine planning matters, relating to the
	development and use of land, and must fairly and
.	reasonably relate to the application concerned.
Planning	A written consent to the carrying out of development issued
Permission	by a local planning authority or, on appeal, by a Planning
	Inspector or the Secretary of State. The permission is
	normally subject to conditions and will lapse if the
	development is not started within a stated period of time.
	Planning Permission for buildings may be in outline where
	the principle is approved, subject to the later submission of
	further applications for the approval of reserved matters.

Secured/Agreed	Contributions that have been agreed within a signed legal document. These contributions have not been collected and if the planning applications are not implemented or trigger points raised then they will never be received or received in full.
Supplementary Planning Document (SPD)	Adopted policy statements that either elaborate key policies set out in the Local Plan or set out how policies apply to a particular site. They are prepared to cover particular development topics, or area based issues, such as planning briefs. SPDs are a Material Consideration in the determination of planning applications and were formerly known as Supplementary Planning Guidance (SPG).
Trigger	Sets out when a Developer Contribution is to be provided. For example, employment & training contributions are often required prior to the commencement of development, whereas open space funding may not be required until development is ready for occupation.
This Financial Year	Unless stated otherwise, this refers to the period 1 April 2021 – 31 March 2022 .

